## **Existing Sign Inventory**

## TAMPA INTERSTATE STUDY

(the I-275/I-4 Downtown Interchange Operational Improvement)


WPI No. 7140004, State Project No. 99007-1402, FAP No. IR-9999(43)

Interstate 275 (I-275) from the Hillsborough River to Floribraska Avenue and Interstate 4 (I-4) from the I-275/I-4 merge to east of 22nd Street (Section 10320-MP 0.0 to MP 0.7 and Section 10190-MP 6.389 to MP 8.49) approximately 4.5 kilometers (2.8 miles) in length.

Prepared For
FLORIDA DEPARTMENT
OF
TRANSPORTATION


Prepared By GREINER, INC.


**MAY1996** 




## **Table of Contents:**

KEY MAP
NORTHBOUND I-275 --- (1-13)
SOUTHBOUND I-275 --- (14-29)
EASTBOUND I-4 --- (30-38)
WESTBOUND I-4 --- (39-48)
COLLECTOR DISTRIBUTOR --- (49-55)














I-275/I-4 Downtown Interchange Operational Improvements



The state of the s



l-275/r-4 Downtown Interchange Operational Improvements





k275/k4 Downtown Interchange Operational Improvements





































































I-275/I-4 Downtown Interchange Operational Improvements

